Alabaster Bike Path & Arboretum 🛛 🥻 🍻 This 4-mile pathway and arboretum winds



its way from the southern edge of Tawas City through wooded areas and along the Lake Huron shores. The trail curves in and out of the woods and has a state-of-the-art wooden guard rail that keeps users safe from road traffic. The trail starts at Alabaster Road and goes to Townline Road. The Alabaster

A nature lover's paradise! The park sits on a point that juts out into Lake Huron. Sandy beaches run

along both the bayside and lakeside of the point.

pathway connects to a Tawas pathway that runs through the entire Tawas Bay area and out to Tawas Point State Park.

Tawas Point State Park & Liahthouse



For hikers, an interpretive trail runs from the

campground to the tip of the park's sandy crescent. Because of its location it attracts a large variety of waterfowl and shorebirds. A birding festival occurs the 3rd weekend in

May. The site is also home to a large monarch butterfly population.

Campground: There are 193 modern sites, 4 cabins, and a yurt with a shallow, child-friendly swimming beach. There is also a pet-friendly beach, horseshoe pits and a vollevball area.

Day-Use: The day use area has a mile of sandy beach on Lake Huron with picnic tables and grills. There is a beach concession that offers great food and drinks. A catch and release fishing pond is also available.

Tawas Point Lighthouse: Located within Tawas Point State Park, the lighthouse has been in service since 1876. At night, the keeper's house and tower are illuminated with exterior lights. Tours are available during the summer months.

Directions: From East Tawas, take US 23 north one mile to Tawas Beach Road. Turn right and proceed 2.5 miles. A DNR entry fee/permit is required.

michigan.gov/dnr 3 East Tawas City Park Campground



睁开∰♥ゑゑる

Long one of Michigan's most popular family campgrounds, the East Tawas City Park features 178 available campsites with full hookup including Cable TV. The park Day-Use area features a 36' octagonal gazebo, 2 sets

of horseshoe pits, a "Mystery Ship" themed play structure, picnic tables and grills for your enjoyment. The gazebo is also available for private rental. The campground and Day-Use area also feature 1,600' of groomed, sandy beach that is open to the public for no charge. An easy access to fishing is off the State Pier. easttawascitypark.com

lortheast MI Regional Farm Market



Operated Wednesdays at AuSable Shoreline Park in Oscoda and Saturdays at Gateway Park in Tawas City. This market runs rain or shine from Memorial Day until October. Great vendors offer heirloom veggies, organically grown greens, cheeses, berries, honey

products, prepared foods, pastries, eggs, potted herbs, soaps and skin care, large bouquets, plants, and much more. Shake the hand that feeds you!



Wonderful bird-watching opportunities abound in this 5,000 acre wetland complex. Of special interest are the Osprev nesting platforms. Herons. Bitterns. plus many other wetland bird, insect, mammal, reptile, amphibian and plant species make this marsh their home. During the spring

6 Lumberman's Monument

and fall migratory seasons, it is a stopover for several types of waterfowl. Tuttle Marsh is a favorite destination during the annual mid-May Tawas Point Birding Festival, Location: From Oscoda, take Old U.S. 23 approximately five miles to Tuttle Marsh Rd, then turn left into the entrance road. From Tawas, travel north on Wilbur Rd to Sherman Rd, turn right on May Rd, right on Brooks Rd, left on Swan Creek Rd. left on Davison and follow to Tuttle Marsh Rd.

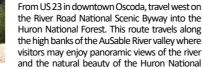
ausablevallevaudubon.com



7 Huron National Forest & River Road National Score River Road National Scenic Byway







Forest. The US Forest Service offers primitive campsites along the riverbanks and on islands of the AuSable River. Full-service

camping is available along the Foote Pond reservoir at Oscoda Township's Old Orchard Park Campground. The Huron National Forest and AuSable River valley offer opportunities for fishing, canoeing, swimming, birding, hunting, snowmobiling, and Michigan's "Capital of Cross Country Skiing" at Corsair Park. www.byways.org

forestcamping.com www.oldorchardparkcampground.com

ō

8 AuSable River Queen

http://fs.usda.gov

A double-decker, authentic paddle wheel patriotically painted in Red. White and Blue! Two-hour excursions offer a view of wildlife and beautiful scenery and you can relax as the captain narrates this area's colorful history. It is a popular fall color destination, requiring reservations for weekend trips. The AuSable River Queen is accessible with a heated lower

deck, snack bar, and onboard restroom facilities. It accommodates tour bus groups and can be reserved for wedding receptions or special occasions.

ausableriverqueen.com



Public parks and resorts along Oscoda's Lake Huron shoreline include uncommon stretches of "Sugar Sand" swimming beaches. Oscoda Township Beach Park is located at the east end of River Road. This park features a 300 hundred foot

observation and fishing pier, playground equipment, skateboard ramps and obstacles, water spray park, basketball court and public restrooms. Free concerts are offered at the "Community Bandshell" at 7 pm Thursday evenings during the summer. Three miles north of downtown are the Huron Sunrise Park and the MDOT Rest Area. These two parks provide public access to one mile of undeveloped Lake Huron beach and shoreline. Oscoda public parks are open from sunrise to 10 pm. oscoda.com oscodachamber.com

10 AuSable Shoreline Park 开机 🔝 🖻 🛬 🐧



The site has everything a water lover could want. The park has a beautiful sandy beach, harbor, boat launch, and marine facilities. There are fully handicapped accessible features including a birding platform, boardwalk and picnic facilities just south of the AuSable River Bridge.

2019

National Forest

forestcamping.com

ARTrail

145-mile birding trail

artownmichigan.org

sunrisecoastbirding.org

200-mile arts & culture trail

Campground Guide

Sunrise Coast Birding Trail



Also featuring: Shipwreck Alley, Ocqueoc Falls, and Historic Mill Creek!

Tourism Information

Oscoda-AuSable Chamber of Commerce oscodachamber.com 4440 North US 23 1-800-235-4625 Oscoda, Michigan 48750

Oscoda Area Convention & Visitors Bureau oscoda.com PO Box 572 1-877-8-OSCODA Oscoda, Michigan 48750

Tawas Area Chamber of Commerce 228 Newman Street, East Tawas, MI 48730 tawas.com 1-800-55-TAWAS 989-362-8643

Tawas Bay Tourist & Convention Bureau tawasbay.com PO Box 10

1-877-TO-TAWAS Tawas City, MI 48764

Up North Trails 5.300 miles of trails in Northern MI! upnorthtrails.org


Michigan DNR michigan.gov/dnr

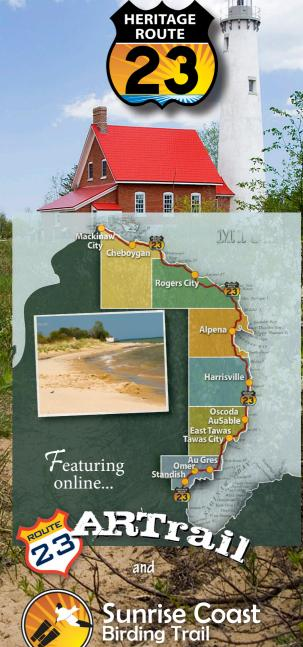
National Scenic Byways byways.org

Huron National Forest fs.fed.us

Funding for this brochure was made possible through: MI Department of Transportation. Technical assistance and brochure design provided by: Northeast MI Council of Governments. Video production funded by Michigan DEO Coastal Zone Management Program Cover photo courtesy of MDOT

BROCHURE COMMODITY CODE 8014-0748

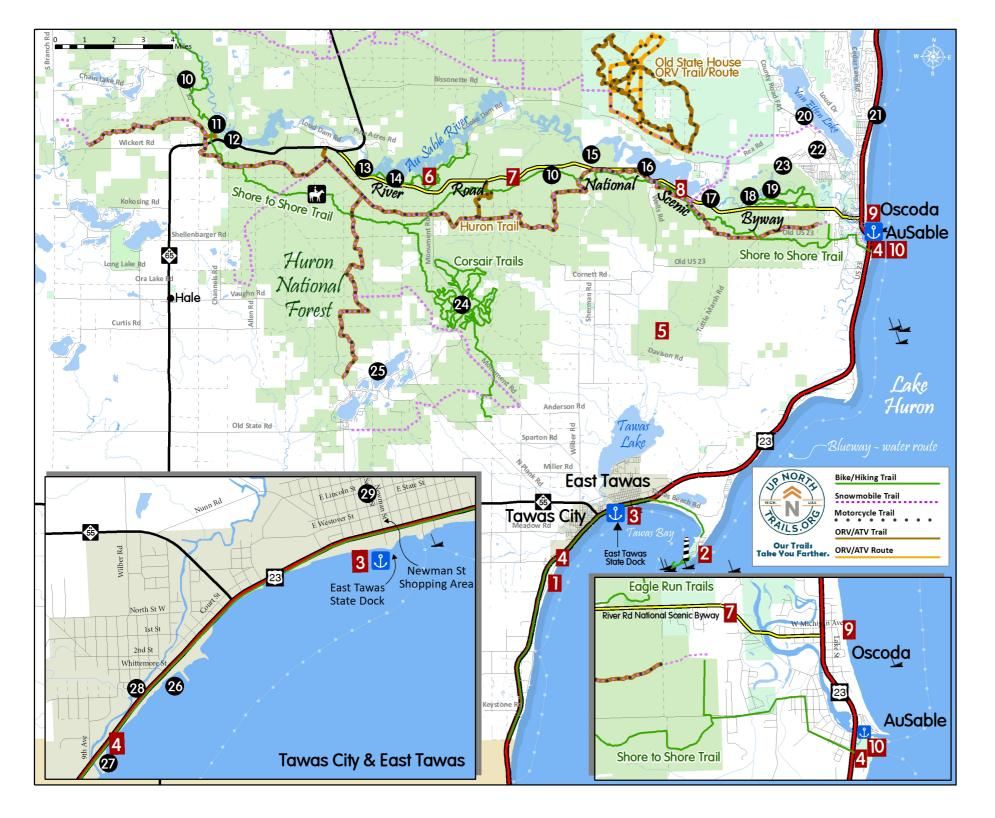




www.heritage23.com







PURE MICHIGAN	Oscoda -	- AuSak	ble - T	awas
BYWAY	The US 23 Her Pure Michigar	itage Route…a Byway along l	n official 20 .ake Huron')-mile s coast.
1 — 9	Featured attr	actions desc	ribed on	reverse
10 Horse C	amps on the St	nore to Shore	Trail \Lambda	R K
11 Rollway	s Campground	& Picnic Area	Δ	¥ 60
12 Westgat	te Welcome Ce	nter		A R
13 largo Sp	orings Scenic Ov	verlook		
14 Canoers	s' Memorial Sce	nic Overlook		ō
15 Foote Po	ond Scenic Over	look		6
16 Old Orcl	hard Park	▲] , ,	/ 60 🚵	
17 AuSable	e River Scenic O	verlook		6
18 Whirlpo	ol Access			
19 Eagle Ru	un Trails		k	A 82
20 Van Etter	n Lake State Fore	est Campgroun	nd <u> </u> A	
2 Huron S	unrise Park	5 7	¥ 80 🛋	₩ ₩
22 Wurtsmi	ith Air Museum			
23 Clark's I	Narsh Wildlife A	vrea		
24 Corsair	Trails	Ŧ		K I
25 Round L	ake Campgrou	nd 🗾		A : 7
26 Town Sc	quare Park & Sh	oreline Park	₩.	
-			•	
27 Gateway	•	🛬 7		
28 Veterans	s Park			
29 Tawas B	ay Playhouse (•		
	Heritage Route		ional Scenic Byv	
Marina	<u> </u>	king Water		ain Biking
Boat Laun			Bike Tra	obile Trail
Camping		llife Viewing	Walkin	
Restroom	Ä		X Ski Trai	-
Swimming	g 🚺 Con	cessions	Horse 1	
Bandshell	I Fish	ing	ATV Tra	ils
Scenic Vie	ews 🔀 Kaya	k/Canoe Launch		